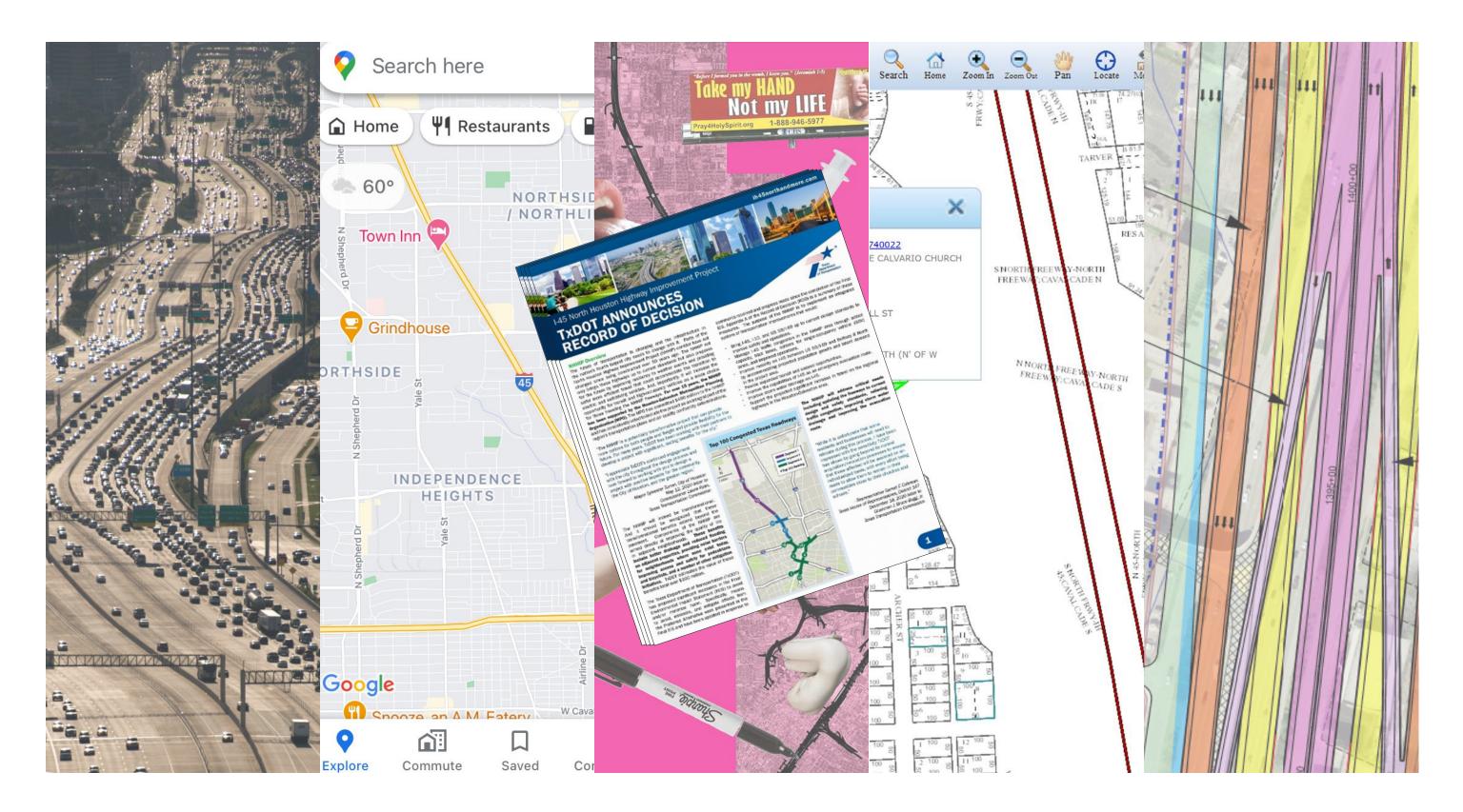
Freeway Architectures of Biopolitical Disobedience



IH-45 is an inconceivably large ribbon of infrastructure that acts as a border between political and geographic communities.


IH-45's margin shelters socio-politically marginal architectural programming.

If we take space to be a material constitution of power, then the contested and marginal territory of the NHHIP is a critical site for architectural consideration and engagement.

Through non-hegemonic site analysis and the imagining of counter-futures at four sites along the NHHIP's extent, this thesis:

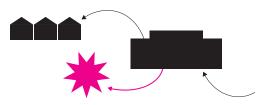
a. Re-conceives of the freeway's marginal territory as site for liberatory praxis, and

b. Theorizes modalities of active engagement with megastructures and megaprojects.









II. INTERCHANGE Intimate Publics



III. MEDICALIZATION Death in Life





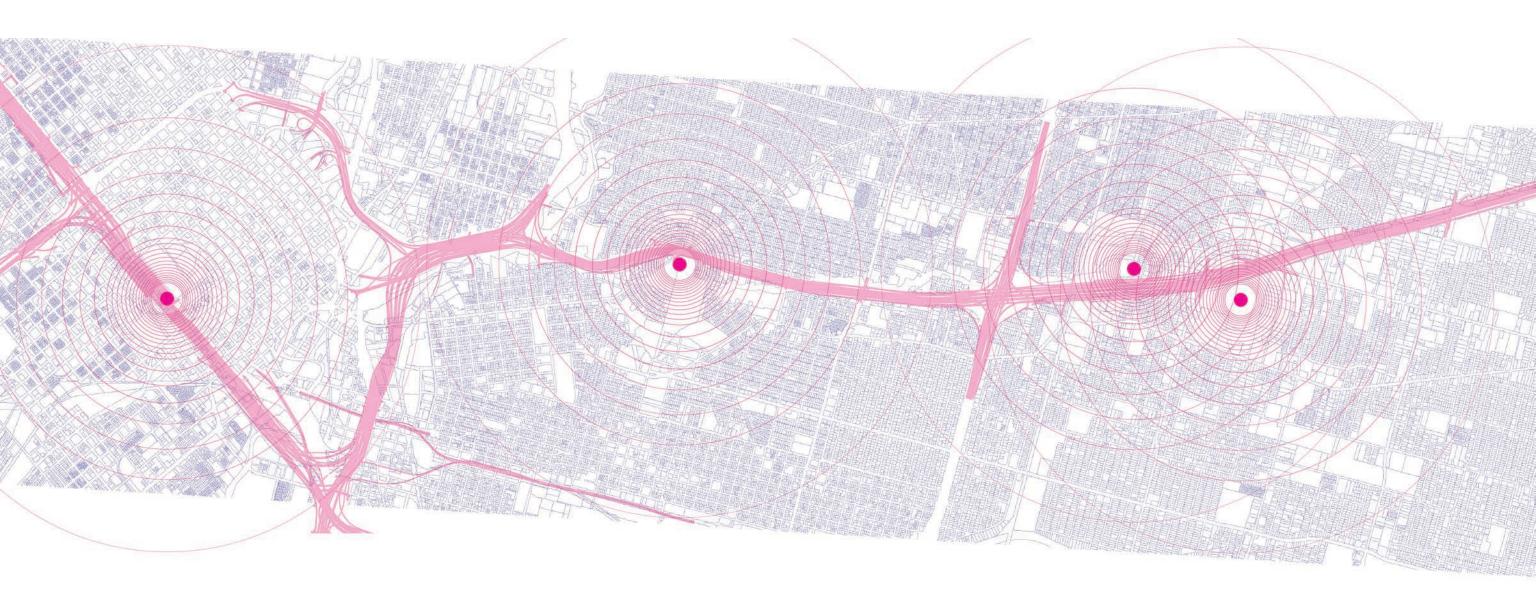
The thesis explores four architectures. That is to say, the thesis explores four behaviors of power.





TERRITORY

Biopolitics regulates and disciplines the population as a normative abstraction of its constituent identities. Similarly, territory is regulated and disciplined as a normative abstraction of spaces and architectures. The creation, maintenance, and contestation of borders is necessarily a component of this regulation and discipline, because without borders there could be no thing that is 'territory.' Houston is a fiercely diverse and fiercely segregated city. Nearly 700 square miles of territory is subdivided into political communities with distinct borders and identities. Because Houston experienced its most ambitious growth in the latter half of the twentieth century, many of its neighborhoods have grown up against freeways as borders.



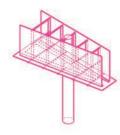
MARGINALITY


The freeway is a dynamic, contested, conflicted space that produces marginal and heterotopic architectures. Parcels that face the freeway frontage road are more a part of the infrastructure itself than any political or geographic community. While the architecture of this interstitial territory does not often have a big A, the margin is an ideal vantage point from which to view the center, and can enable liberatory praxis.




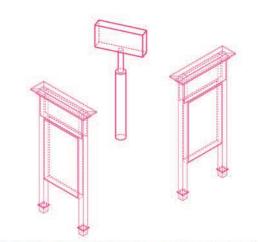
TECHNOLOGY

The freeway and the territory spreading out from it are represented to us through satellite photography, HCAD filing, GoogleMaps, and the dismally complicated technical documentation produced by TxDOT. Mapping is a political act and maps themselves are technological devices for the administration and regulation of territory because they control how it is represented and interfaced with. Maps, apps, and interactive databases are to territory what demographics are to the population and should be taken as central tools for the state's enforcement of norms and biopolitical imperatives.





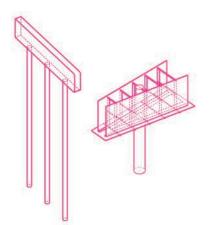




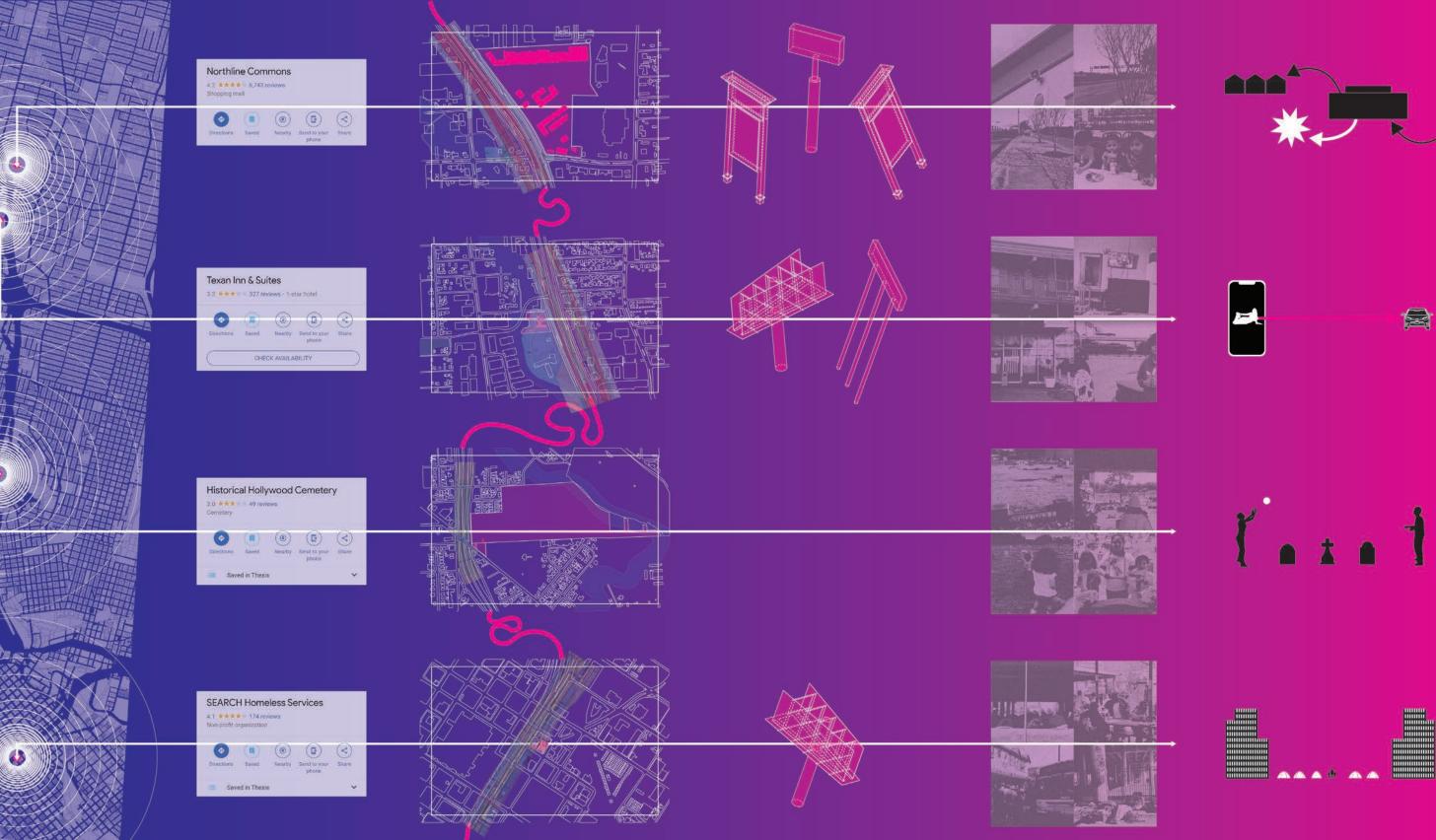


EXPERIENCE

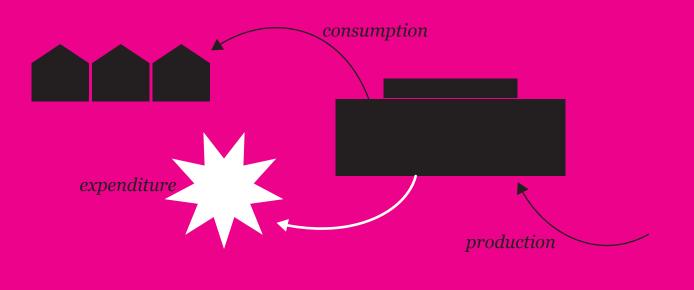
The experience of freeway driving has been parsed from Banham to Baudrillard. Our academic imagination produces a view from the road, with the freeway as a grand connector between 'here' and 'there.' Similarly, the NHHIP is sold under the priority of connecting Houston's ever-creeping suburban outskirts with its flaccid central business district. However, many of the communities adjacent to the NHHIP's extent are neither 'here' nor 'there,' and understanding this relationship is necessary to accurately represent and appropriately interact with the infrastructure.







I. EXPENDITURE



The Accursed Share


Production, consumption, and expenditure are concentrated along freeway frontage roads in the form of strip retail. This counter-future exposes participants to Bataille's theory of general economy by producing a spectacle of expenditure.

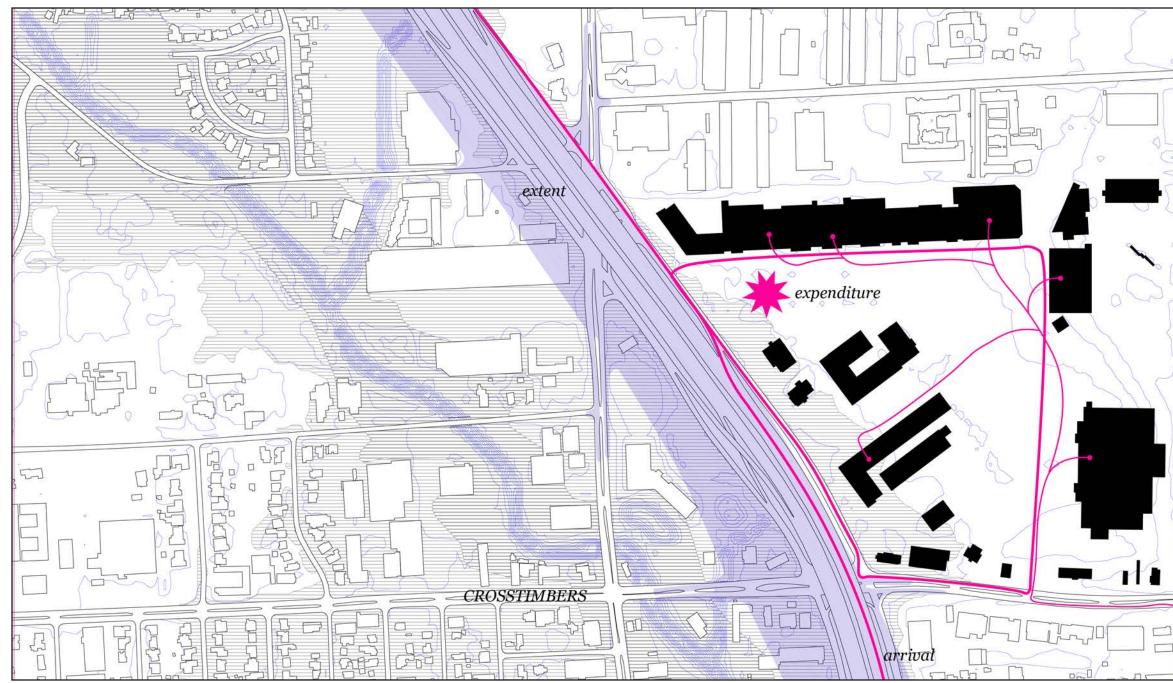
We view economy as a relationship of production and consumption, but that is reductive in many ways...

.....s

Economics requires a massive share of commodity be expended just to be expended.

> Some people call this expended commodity *la part maudite*; the accursed share.





Northline Commons Site Plan

LE 80 10 D DL D D D DR GOD D \$7 D D D 명망 C 000 departure M 년 0



II. INTERCHANGE



Intimate Publics

Heterotopias of deviance are spaces 'without place' where non-normative behavior is allowed to occur. Historically such spaces have been private, but networks of digital publics complicate our spatial understanding of deviance. This counter-future projects the digital public space of a physically private place onto the freeway, a public place without public space.

The freeway is a public place with no public space. Digital networks accessed in private places produce a multiplicity of public spaces without place.

The dynamics of digital space demand a new understanding of what public space means.

ININGII P

How can we reconcile public space with public place?

1

backpage.com and attill websites have been seizeo

And a set of the set o

And a state of the state of the

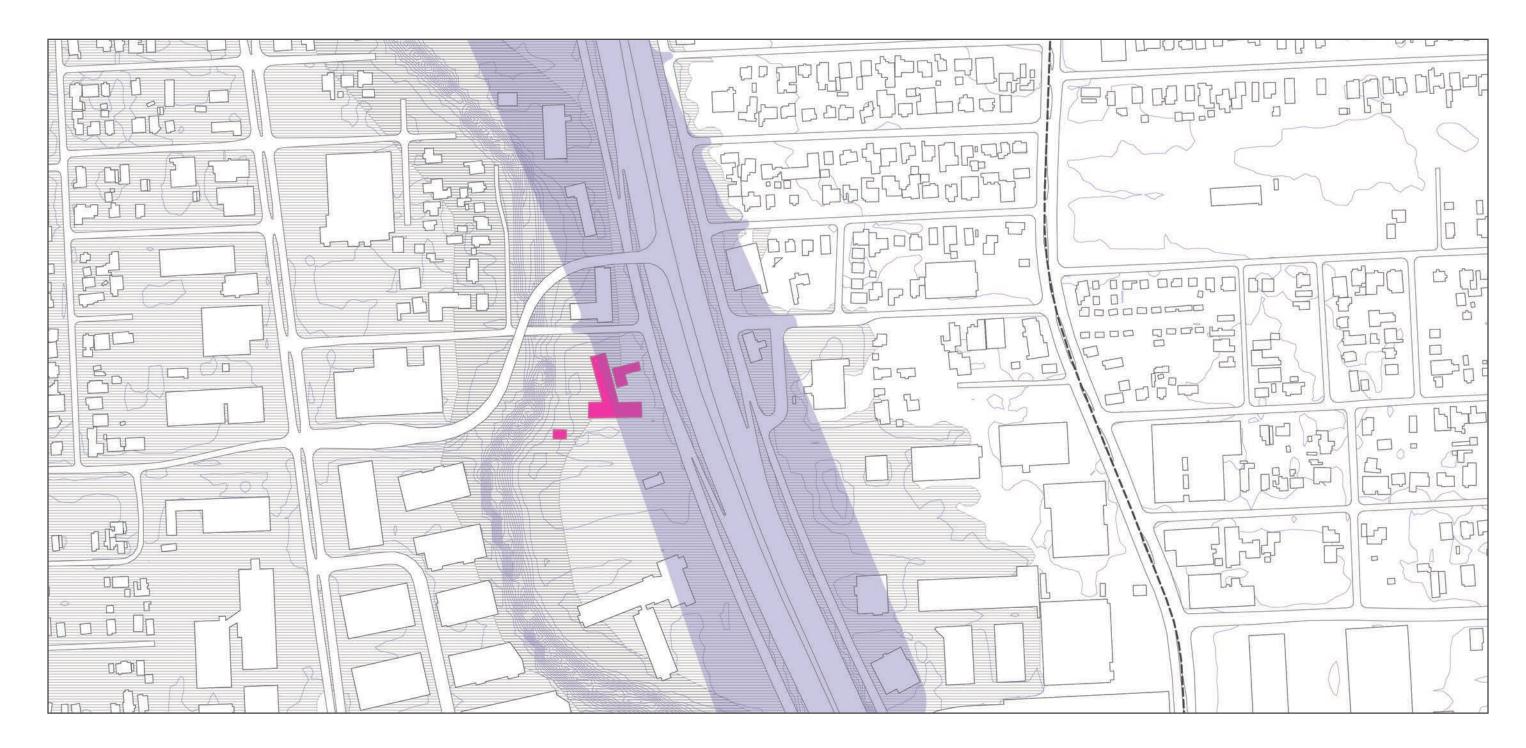
And states and deserve and and the california Atomey General, and the online on using the states of the california Atomey General, and the online on using the states of t

- Coon

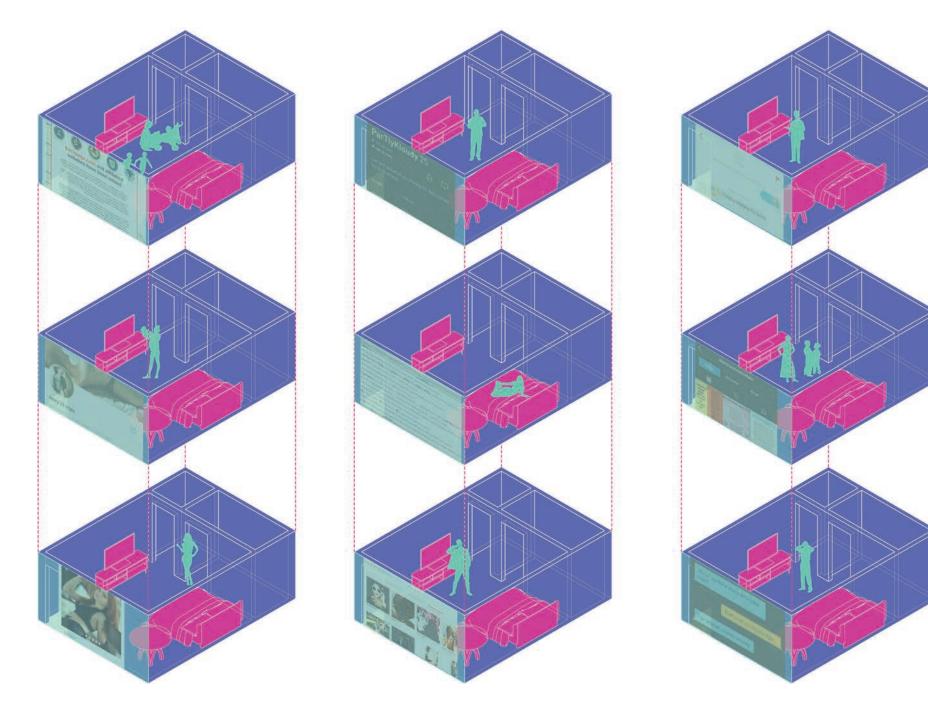
was you need central and the con-

and and returned to you -

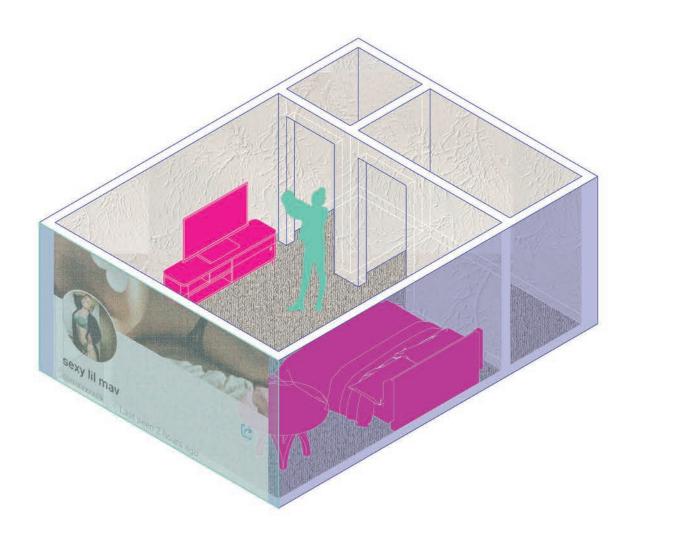
spatolan enforcement action by the Federal Bureau of Investigation, the U.S. Resultspector Service, and the Internal Revenue Service Criminal Investigation bisin, wh analytical assistance from the Joint Regional Intelligence Center. the perces participating in and supporting the enforcement action in cludde three



Texan Inn & Suites Site Plan



Texan Inn Isometric








craigslist







III. MEDICALIZATION



Death in Life

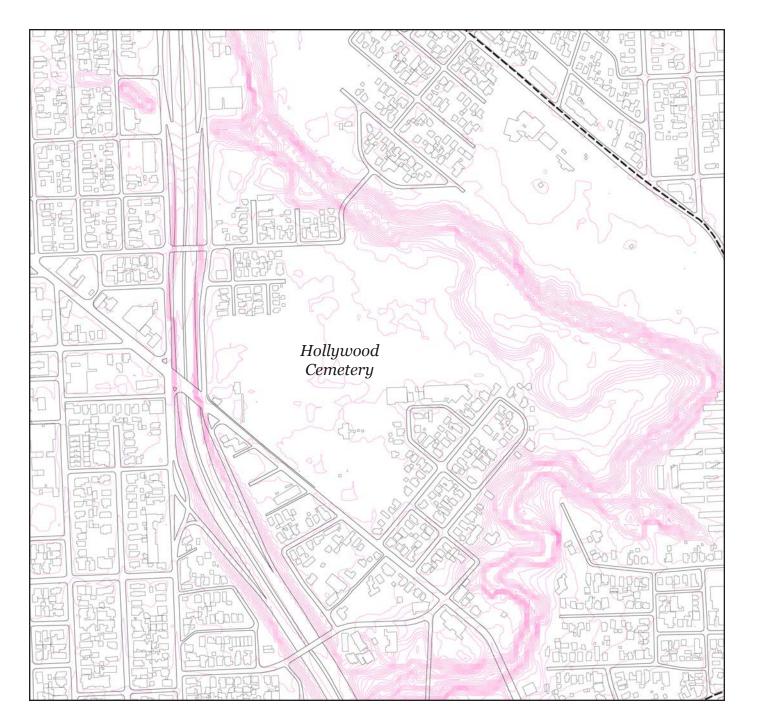
The conception of biopolitics largely consisted of medicalizing our bodies' behavior to manage populations. Ability, sanity, sexuality, fertility, life expectancy, and so on were suddenly transformed into public health data, while their non-normative counterparts were pathologized and rejected. This counter-future recenters death as a part of everyday life to confront the pathologization of non-normative states of being a body.

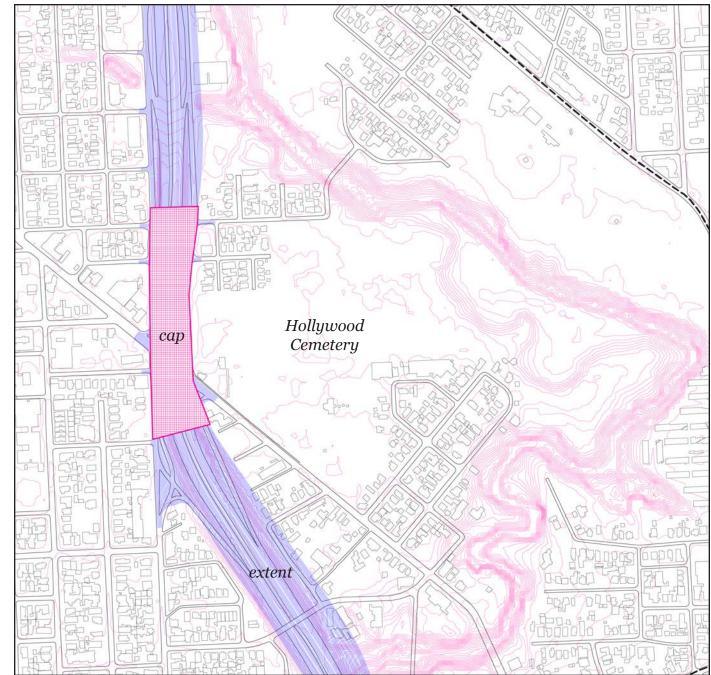
Since the enlightenment, death has been pathologized and isolated in marginal territories like freeway borders.

That's interesting, since cemeteries were once the social and geographic center of communities...

Yes... These days, we fear our own bodies. Maybe cemeteries are not just heterotopias of time, as Foucault wrote, but of crisis as well...

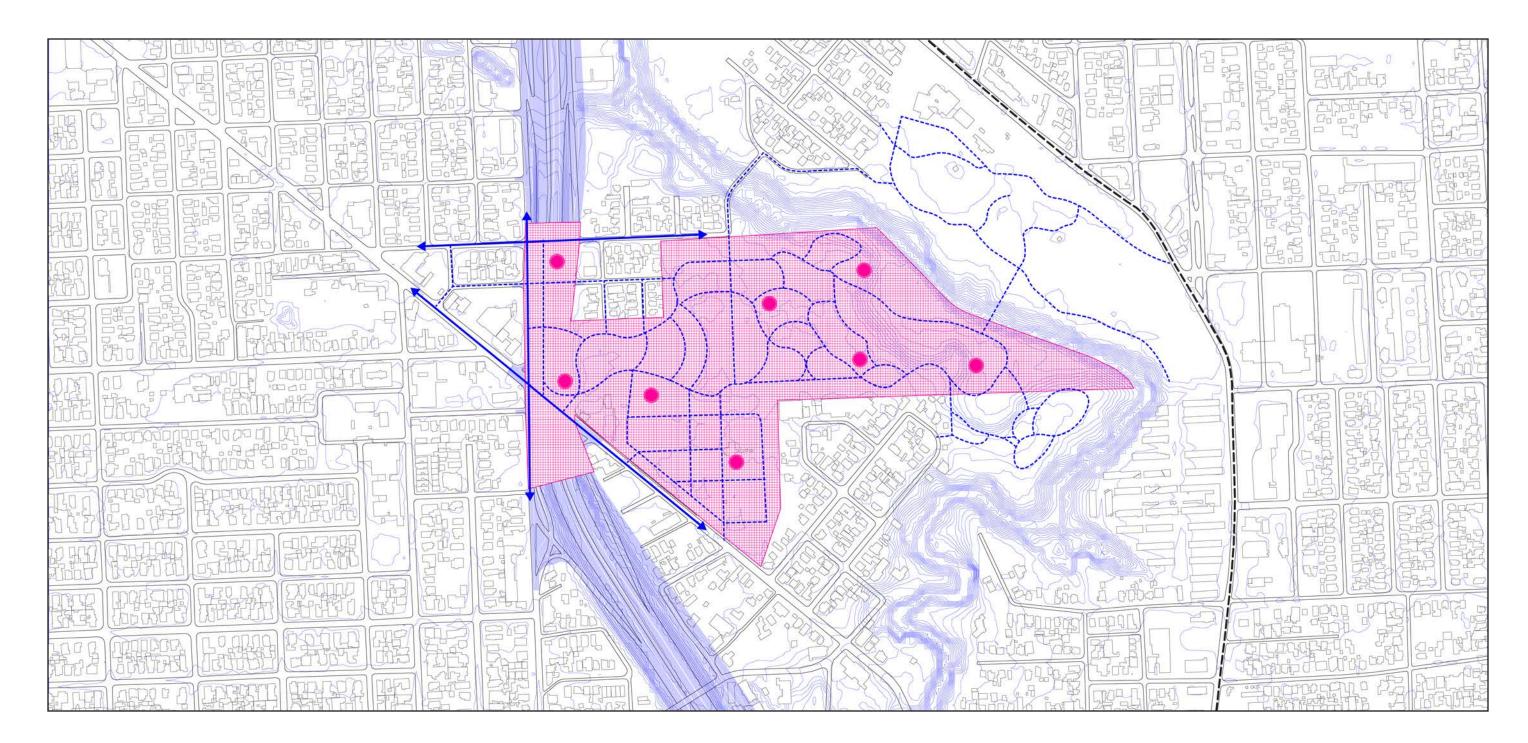




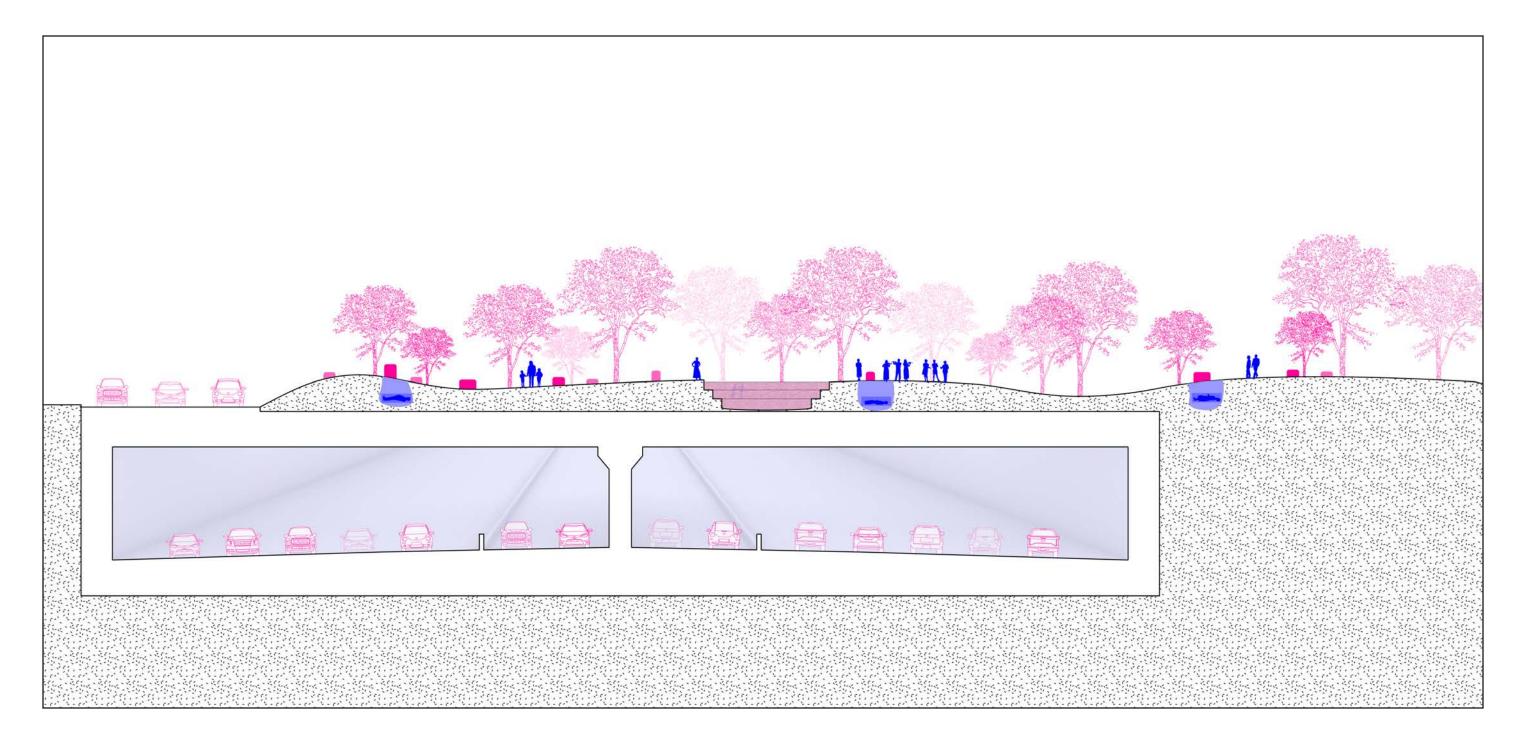


Existing

TxDOT Proposed



Hollywood Cemetery Site Plan



Hollywood Cemetery Site Section



IV. OTHERING




Repair as Reparations

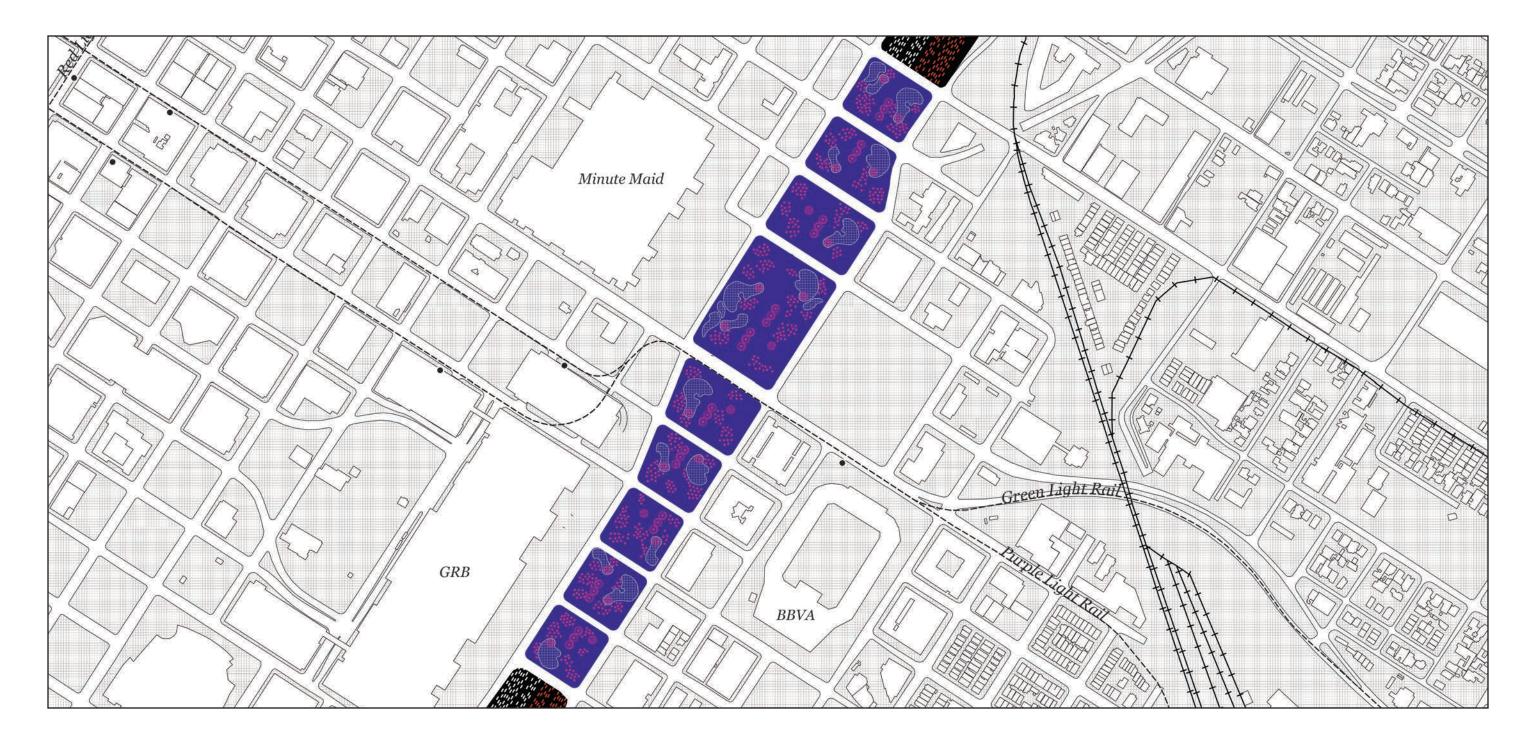
Because the land below and between freeways is public and excluded from any political or geographic community, it is occupied by many houseless people who have been exposed to death as a result of non-normative identities or behaviors. TxDOT ultimately brands the NHHIP as a necessary reparation to freeway infrastructure. This counter-future conceives of the project as a necessary reparation to bodies that have been exposed to death by the state.

The creation of public land out of thin air is an unprecedented opportunity to enact reparations...

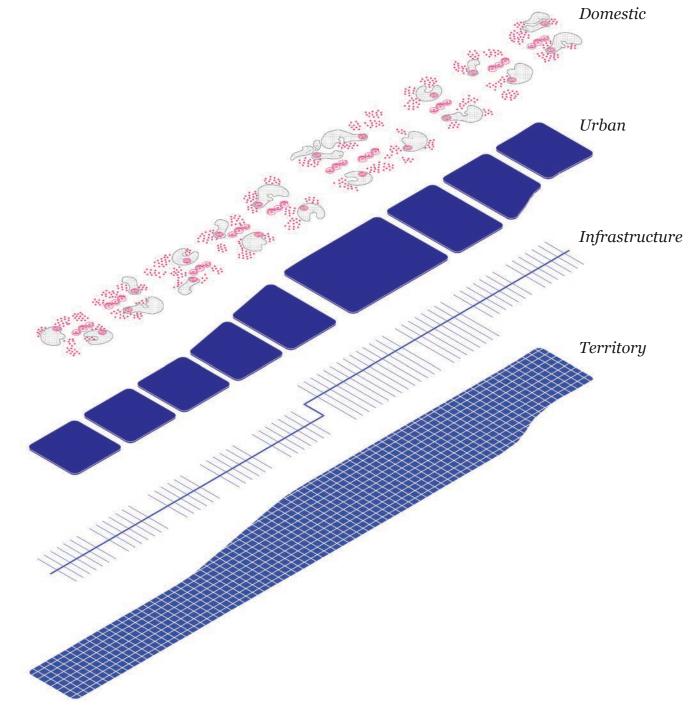
Especially when the process is displacing unhoused residents.

TxDOT's land is our land. Exposing unhoused community members to death while selling our land is violence.

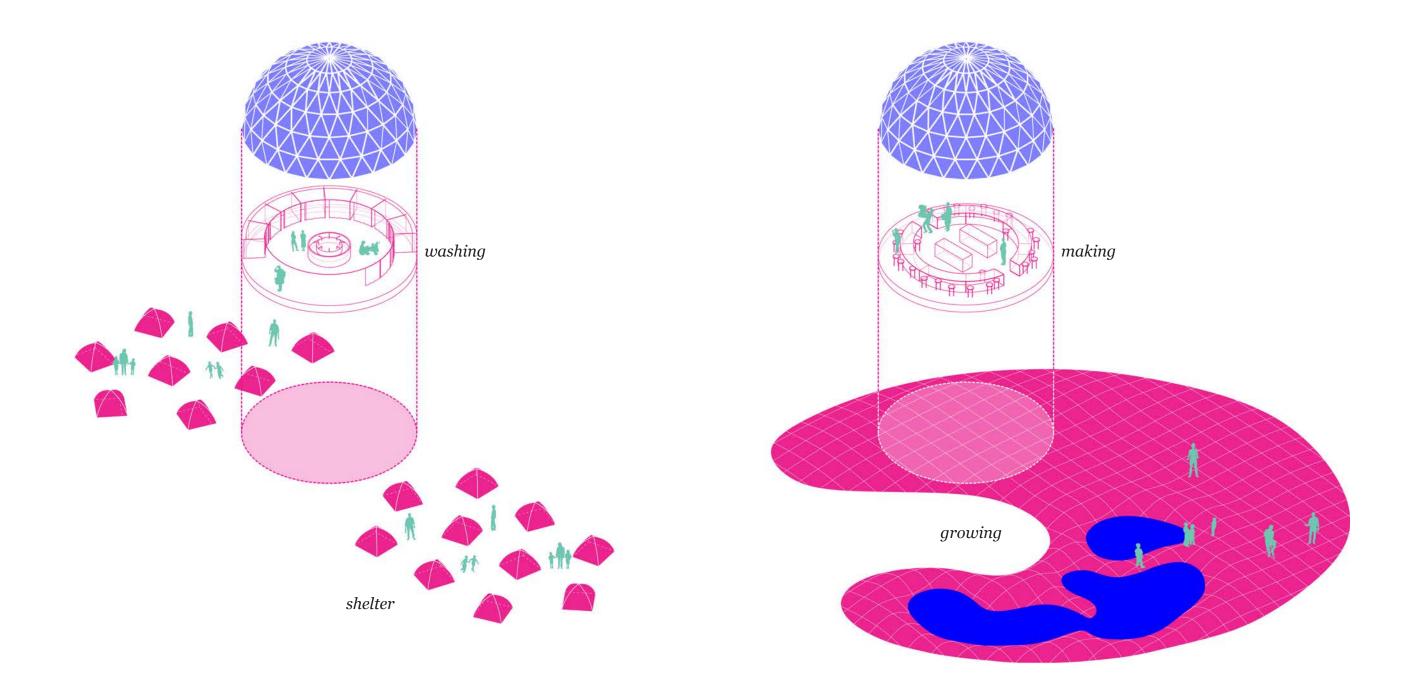




Downtown Cap Site Plan



Digesting Scales



Four Typologies

PROP. TXDOT R.O.W.

